
Saving Our History One Photo At Time **Cruising Ontario 169**

In the vast and diverse province of Ontario, Canada, there are countless hidden gems and fascinating stories waiting to be discovered. One such treasure is the historic Ontario 169, a scenic route renowned for its breathtaking landscapes and rich cultural heritage.

As time passes, preserving our history becomes increasingly important. The act of photographing and documenting these historical sites and landmarks along Ontario 169 allows us to capture and cherish the past, ensuring that future generations can continue to learn from and appreciate our shared history.

Unveiling the Beauty of Ontario 169

Ontario 169 stretches across picturesque towns and landscapes, offering an unforgettable experience for travelers and history enthusiasts alike. From its southern starting point near Lake Simcoe to its northern terminus in Bala, this historical route connects communities and showcases the province's natural wonders.



Erin Ontario in Colour Photos: Saving Our History One Photo at a Time (Cruising Ontario Book 169)

by Barbara Raue(Kindle Edition)

★ ★ ★ ★ 5 out of 5

Language : English File size : 1973 KB Text-to-Speech : Enabled Screen Reader : Supported Enhanced typesetting: Enabled Word Wise : Enabled Print length : 49 pages

Lending : Enabled



Embarking on a journey along Ontario 169 is like stepping back in time. The road winds through quaint villages, meanders alongside crystal clear lakes, and passes by century-old buildings that tell stories of the past. Each town along the way has its own unique charm, filled with friendly locals, charming shops, and locally-owned restaurants, offering a true taste of Ontario's vibrant culture.

Preserving History Through Photography

Photography has always played a crucial role in preserving our history. Through the lens of a camera, we can capture and immortalize moments that may otherwise be lost in the passage of time. Ontario 169 presents countless opportunities for photographers to showcase their creativity and document the beauty of bygone eras.

By photographing historical landmarks, buildings, and landscapes along Ontario 169, we create a visual catalog of our past. Each photo acts as a time capsule, containing stories and memories that future generations can explore and learn from. Through these images, we can ensure that our history remains alive and accessible for years to come.

Discovering Forgotten Gems

One of the remarkable aspects of cruising along Ontario 169 is the chance to stumble upon hidden gems that are often overlooked. While popular tourist destinations have their charm, there's something extraordinary about finding a forgotten treasure off the beaten path.


These hidden gems can be anything from abandoned buildings and forgotten towns to ancient ruins and decaying structures. Capturing these forgotten places through photography allows us to shed light on their stories and bring attention to their historical significance. It gives us the opportunity to uncover forgotten narratives and preserve them for future generations.

Bringing History to Life

While photographs serve as windows to the past, they also have the power to breathe life into history. They evoke emotions, spark curiosity, and transport us to different times and places. By sharing our photos and stories of Ontario 169, we can ignite a passion for history in others and inspire them to embark on their own journey of discovery.

Through social media, online platforms, and community events, we can build a network of individuals who are dedicated to preserving our history. By supporting local historical societies and joining forces with fellow enthusiasts, we can ensure that Ontario's rich heritage continues to be celebrated and cherished.

Cruising Ontario 169 offers more than just a scenic drive; it provides an opportunity to save our history one photo at a time. By capturing the beauty, charm, and stories of this historic route, we can immortalize our shared heritage and educate future generations about Ontario's incredible past.



Erin Ontario in Colour Photos: Saving Our History One Photo at a Time (Cruising Ontario Book 169)

by Barbara Raue(Kindle Edition)

★ ★ ★ ★ 5 out of 5

Language : English : 1973 KB File size : Enabled Text-to-Speech Screen Reader : Supported Enhanced typesetting: Enabled
Word Wise : Enabled
Print length : 49 pages
Lending : Enabled



Erin is a picturesque town in Wellington County about eighty kilometres northwest of Toronto. Erin is an amalgamated town, composed of the former Villages of Erin and Hillsburgh, and the hamlets of Ballinafad, Brisbane, Cedar Valley, Crewson's Corners, Ospringe, and Orton, as well as the former Township of Erin. There are rolling countryside, meandering rivers, small settlement areas and quaint village settings.

The first sawmill was built by the Trout family in 1826, at the lower dam at Erin. They opened a small store, and made potash, used in soap-making. The sawmill was later taken over by William Chisholm, from whom Daniel McMillan rented the mill. Daniel McMillan found that the mill cut very slowly, and decided to buy it, and rebuild it to suit himself. His father, Donald McMillan, tried to persuade him otherwise, for he was only 18 years of age, without funds. Daniel borrowed money to make the first payment, and through hard work and good planning, he was able to meet his obligations. Daniel cleared three acres of land, and renovated the sawmill which had been gutted by fire; he did the framing of the building himself. This was a much faster cutting mill, and from it, he sold lumber at four and five dollars per thousand feet.

Daniel McMillan was the man responsible for the growth of the village, assisted by his brothers, Hugh and Charles. Daniel McMillan, 1811-1849, was the oldest son of Donald McMillan and his wife, Catharine Miller, who came with their family from Scotland in 1822. They settled on lot 19, concession 9, Erin Township, and he also took up lots 14 to 17, on both sides of the 9th line. The land that became

the site of Erin Village consisted of lots 14, 15 and 16.


The village of Erin is located on the west branch of the Credit River which is known for its pure cold water and trout and salmon fishing as it flows towards Lake Ontario. It joined the east branch of the Credit River at "Forks of the Credit", with the east branch finding its source above Orangeville.

Erin is primarily a rural community but, while farming is still an important activity in the town, most of its population works in the nearby cities of Brampton, Mississauga, Guelph, and Toronto. Wander the beautiful downtown, enjoy the shops, and find unique treasures that are great for gifts. Erin boasts an eclectic array of shopping with everything from housewares and home décor, to clothing and toys. Country living meets boutique shopping in this beautiful village.



Compulsion Heidi Ayarbe - A Gripping Tale of Addiction and Redemption

Compulsion Heidi Ayarbe is a profound and captivating novel that delves into the complexities of addiction and redemption. In this article, we...



The Cottonmouth Club Novel - Uncovering the Secrets of a Dark and Sinister Society

Welcome to the dark and twisted world of The Cottonmouth Club, a thrilling novel that will keep you on the edge of your seat from beginning to end. Written by the talented...



The Sociopolitical Context Of Multicultural Education Downloads: What's New In

Living in a diverse and interconnected world, understanding and embracing multiculturalism has become a necessity. Education plays a crucial role in shaping individuals and...



The Epic Journey of a Woman: 3800 Solo Miles Back and Forward

Embarking on a solo journey is a life-altering experience. It takes immense courage, determination, and a thirst for adventure. And that's exactly what Emily Thompson had when...



Florida Irrigation Sprinkler Contractor: Revolutionizing Landscape Care

Florida, known for its beautiful landscapes and warm weather, requires efficient and precise irrigation systems to ensure the lushness and health of its many gardens...



Unveiling the Political Tapestry: Life in Israel

Israel, a vibrant country located in the Middle East, has a political landscape that is as intriguing and complex as its rich history. With its diverse population, cultural...



Life History And The Historical Moment Diverse Presentations

Do you ever find yourself wondering how history has shaped the world we live in today? How different moments, historical figures, and civilizations have shaped...



Miami South Beach The Delaplaine 2022 Long Weekend Guide

Welcome to the ultimate guide for making the most out of your long weekend in Miami South Beach in 2022. Whether you are a first-time visitor or a seasoned...